




We are leaders in the region to realize equity for all. Diversity, racial equity and inclusion are integrated into how we carry out all our work.

psrc.org/equity

Today's Presentation

- Transit Access Work Program
- Where we are at...
 - Case studies
 - Transit access working group meetings
- Next Steps



Regional Transportation Plan calls for PSRC to:



Transit access in RTP:


- Transit-Oriented Development (TOD)
- Walk, Bike, and Roll
- Transit Service
- Drop-off/Pick-up Modes
- Parking



Transit Access Work Program

Task 1: Review existing transit access tools and resources to help identify potential improvements to transit access assessments and next steps.

- This task builds upon past work and will help inform future tasks.
- Work with the Transit Access Working
 Group to assess unique challenges/needs
 for different contexts in the region.



Where We Are At...

Since the September RTODC meeting:

- Working group selected the final locations for case studies
- Staff completed literature review based on final feedback
- PSRC has conducted case studies by working with local staff


Transit Access Working Group convened on December 1st:

• Staff compiled early recommendations on next steps



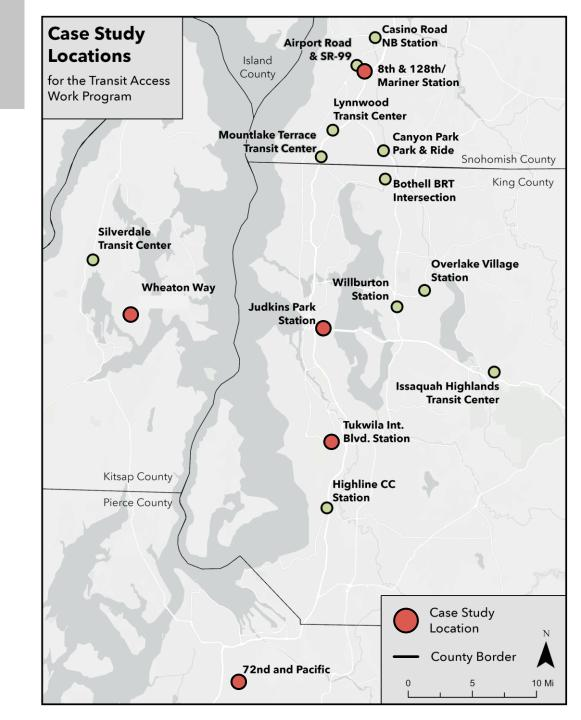
September Transit Access Working Group Meeting

- Working group members agreed to select **five locations** across the region.
- At least one case study location in each county.
- Locations represent different contexts and accessibility challenges.
- Emphasis on **equity** and **MOD** program availability.



Case Study Locations

- Kitsap: Wheaton Way Transit Center, Bremerton
- Pierce: 72nd St S & Pacific Ave, Tacoma
- King:
 - Judkins Park Station, Seattle
 - Tukwila International Blvd. Station
- Snohomish: Mariner Station (8th Ave W & 128th St S)



Summary of Local Staff Feedback on Checklist

- It is difficult to answer some checklist questions due to a lack of reliable and/or relevant data. Some agencies expressed difficulty determining the availability of data resources and accessing recent and accurate datasets.
- Some local staff suggested including **additional questions**, including MOD-related questions.
- Many answers require additional notes and explanations.

Preliminary Findings

- Data is often difficult to access or cumbersome to request from jurisdictions and transit agencies.
- Current tools inadequately address equity, safety, and newer technologies.
- Existing tools are lengthy and static, requiring significant staff time and effort to use. There is potential to streamline tools and make them more interactive and user-friendly.
- Ensure the update accounts for future/planned station locations.
- Tools are not fully interconnected and difficult to identify roles/responsibilities for transit access improvements.
- Potential need to market and provide periodic updates to new tools to ensure their utility to stakeholders.

Next Steps

December 2023:

- Complete case studies
- Develop final report based on feedback

Early 2024: Final report out on Task 1 with recommendations on next steps

 Transit Access Working Group Meeting #4 in late January

Periodic updates to committees and boards throughout process

